Archaeological Monitoring of Land to the rear of 37-43 High Street, Chatham, Kent

NGR: TR 575371 167993



Planning application MC/13/0007 Report for Chartway Group Ltd

SWAT ARCHAEOLOGY

Swale and Thames Archaeological Survey Company The Office, School Farm Oast, Graveney Road Faversham, Kent ME13 8UP Tel; 01795 532548 or 07885 700 112 info@swatarchaeology.co.uk www.swatarchaeology.co.uk

Contents

| 1.0 SUMMARY | 4 |
|-----------------------------------|---------|
| 2.0 INTRODUCTION | 4 |
| 2.1 PLANNING BACKGROUND | 4 |
| 3.0 SCHEDULE OF VISITS | 5 |
| 4.0 AIMS AND OBJECTIVES | 5 |
| 4.1 PROPOSED GROUNDWORKS | 5 |
| 4.2 CONFIDENCE RATING | 5 |
| | GROUND5 |
| 6.0 METHODOLOGY | 6 |
| 7.0 RESULTS | 7 |
| 7.1 GENERAL | 7 |
| 8.0 FINDS | 7 |
| 9.0 DISCUSSION | 7 |
| | 7 |
| | 7 |
| REFERENCES | 8 |
| | |
| APPENDIX 1 - KCC HER Summary Form | 8 |

Plate 1. Aerial Photograph of site (Google 2013)
Plate 2. Piling
Plate 3. Ground reduction
Plate 4. View of site
Plate 5. View of river frontage
Plate 6. View of piling on river frontage

List of Figures Figure 1. Site plan Figure 2-3. Proposed development

Archaeological Monitoring of Land to the rear of 37-43 High Street, Chatham, Kent

Date of report: 08/04/14



Plate 1. Aerial view showing the site prior to development.

(GoogleEarth 7/9/2013, eye alt 117m).

1.0 Summary

1.1. From 10th December 2013 to 24th March 2014 Swale and Thames Archaeological Survey Company (SWAT Archaeology) carried out an Archaeological Watching Brief on ground works involved in the build of a new building to provide 33 two bed and 7 one bed flats with parking to ground floor, river walkway access and other associated works at the site of 37-43 High Street, Chatham in Kent (Fig. 1 & Plate 4).

1.2. The works were carried out on behalf of Chartway Group Ltd.

1.3. An Archaeological Watch was kept during the machine piling and pile cap reduction (Plates 2-4).

The archaeological work was undertaken in three phases.

Phase 1: CFA type piling (Plate 2).

Phase 2: Site reduction around pile caps (Plate 3).

Phase 3: Formation of a new sea wall with steel shuttering and backfill (Plate 6).

Phase 4: Services trenches that were to connect to the existing services of the adjacent road were also watched.

1.4. The Archaeological Watching Brief was to watch for any signs of any archaeological below ground impact.

1.5. The Planning Application Number for the development is MC/13/0007.

1.6. Although the archaeological potential was highlighted in the KCC Specification the Archaeological Watching Brief revealed no buried archaeological features and no archaeological finds were retrieved.

2.0 Introduction

2.1 Planning Background

Planning application MC/13/0007 was submitted to the Local Planning Authority, Medway Council. KCC Conservation Group on behalf of the Local Planning Authority (LPA) requested that an Archaeological Watching Brief be undertaken in order to record any archaeological remains uncovered during the development work. The following condition (12) was attached to the planning consent:

4

No development shall take place until the applicant, or their agents or successors in title, has secured the implementation of a watching brief to be undertaken by an archaeologist approved in writing by the Local Planning Authority so that the excavation is observed and items of interest and finds are recorded. The watching brief shall be in accordance with a written programme and specification that has been submitted to and approved in writing by the Local Planning Authority.

Reason: To ensure that features of archaeological interest are properly examined and recorded in accordance with policy BNE21 of the Medway Local Plan 2003.

3.0 Schedule of Visits

Dr Paul Wilkinson MifA monitored the excavation works from 10th December 2013 to 24th March 2014.

4.0 Aims and Objectives

4.1. The reason for the monitoring and recording, were to:

'contribute to heritage knowledge of the area through the recording of the archaeological remains exposed as a result of excavations in connection with the groundworks' (KCC 2013)

4.2. A full programme of proposed works by the contractor were made available to SWAT Archaeology before the on-site monitoring took place.

4.3. Confidence Rating

No factors hindered the recognition of archaeological and deposits during the monitoring and recording exercise.

5.0 Archaeological and Geological Background

5.1 The site is located to the rear of 37-43 High Street, Chatham, Kent and is bounded by the river Medway to the north, Mid-Kent Wharf to the east and by Anchorage House to the west. The site itself comprises hard standing with an open-sided structure on the eastern side of the site used for car parking. The sea wall on the northern boundary is in a state of disrepair. Below lies the intertidal mudflats of the River Medway with boats including a barge are moored close to the site boundary. There is no evidence for timber hulks been used to stabilise the river bank.

5.2 Archaeological Sources (HER search 04/09/13)

There are a number of designated heritage assets in the near vicinity of the proposed development site including at least three listed buildings (TQ 76 NE 437, TQ 76 NE 1222, and TQ 76 NE 439, nearby is the site of Chatham Brewery (TQ 76 NE 366) which was operated by the Best family from 1666 and functioned to 1864 when it closed and subsequently demolished. To the east Chatham Sun Pier (TQ 76 NE 270) first build in 1765, improved in 1864 and subsequently destroyed in a gale in 1885 to be rebuilt in the 20th century. To the west an archaeological investigation (TQ 76 NE 399) revealed the road frontage wall and brick cellar of a probable 18th century building.

There are three listed buildings in the vicinity of the Site. These are an early 18th century building at 35 High Street (TQ 76 NE 437), a listed building No. 4 Hammond Hill dating from c.1600 (TQ 76 NE 1222) and the listed building Reliance House built in 1930 (TQ 76 NE 439).

In addition Sir John Hawkins Hospital dating to 1592, and the 11th century St Bartholomew's Chapel are located to the west of the site along the High Street.

5.3 The underlying geology at the site according to the British Geological Survey map is Bedrock geology of chalk of the Lewes Nodular Chalk Formation (BSG website 1: 50,000). Site levels are in the region of 4.00mOD.

6.0 Methodology

6.1. The Watching Brief was conducted in accordance with the Archaeological Specification, and it also complied with the Institute of Field Archaeologists' Standards and Guidance for Archaeological Watching Briefs (IfA: 1994, revised Oct 2008).

6.2. The works comprised the observation of all ground works, including the inspection of any revealed subsoil and natural deposits for archaeological features and finds.

6.3. The Watching Brief was carried out in four phases according to the needs of the building contractors.

6.4. All excavation was carried out under the constant supervision of an experienced archaeologist.

6.5. Where possible the areas of excavation were subsequently hand-cleaned with the intention of revealing any observed features in plan and section.

6.6. If found archaeological features under threat were to be excavated to enable sufficient information about form, development date and stratigraphic relationships to be recorded without prejudice to more extensive investigations, should these prove to be necessary.

6.7. The archaeological watching brief was carried out in accordance with current IfA Standards and Guidance, (IfA: 2008), and the methodology itemised in the Archaeological Watching Brief Specification produced by the Heritage Conservation Group, KCC (July 2013).

7.0 Results

7.1 General

No archaeological features or finds were revealed or recovered.

8.0 Finds

No buried archaeological features were located in the Archaeological Monitoring phase and no finds were retrieved.

9.0 Discussion

The Watching Brief phase of works on the site preparation for development started with the piling operation followed by ground reduction around the pile caps. The reduction of the areas around the pile caps was through a demolition zone of hardcore with no subsoil or chalk bedrock revealed. The stabilisation of the river bank was by sheet piling followed by infill with hardcore capped by concrete.

10.0 Conclusion

The Archaeological Monitoring has fulfilled the primary aims and objectives of the Specification. As far as it is known no buried archaeological features have been affected as a result of the development.

11.0 Acknowledgments

SWAT Archaeology would like to thank Chartway Group for commissioning the works.

Dr Paul Wilkinson, FRSA., MIfA

7

References

HER data (KCC 2013)

IFA (1994 & 2008) Standards and Guidance for Archaeological Watching Briefs KCC (2013) Specification for an Archaeological Watching Brief Land to the rear of 37-43 High Street, Chatham, Kent ME4 4EN

APPENDIX 1 Kent County Council HER summary form

| Site Name: Land to the rear of 37-43 High Street, Chatham, Kent | | |
|---|---------|--|
| Site Address: | | |
| See above | | |
| | | |
| | | |
| Summary: | | |
| An Archaeological Watching Brief was carried out from 10 th December 2013 to 24 th March 2014 on the above site. No archaeological remains were revealed. | | |
| | | |
| | | |
| | | |
| | | |
| | | |
| District/Unitary: Medway | Parish: | |
| Period(s): | | |
| | | |
| | | |
| | | |
| | | |
| NGR (centre of site : 8 figures): 575371 167993 | | |

| (NB if large or linear site give multiple NGRs) | | |
|--|-----------------------------------|--|
| Type of archaeological work (delete) | | |
| Watching Brief | | |
| Date of Recording: 10/12/13-24/03/14 | | |
| Unit undertaking recording: SWAT Archaeology | | |
| Geology: Chalk | | |
| Title and author of accompanying report: | | |
| Archaeological Monitoring of Land to the rear of 37-43 High Street, Chatham, Kent. | | |
| P. Wilkinson | | |
| | | |
| | | |
| Summary of fieldwork results (begin with earl | iest period first, add NGRs where | |
| appropriate) | | |
| n/a | | |
| | | |
| | | |
| | | |
| | | |
| | | |
| | | |
| | | |
| | | |
| | (cont. on attached sheet) | |
| Location of archive/finds: SWAT Archaeology | | |
| Contact at Unit: P Wilkinson | Date: 08/04/14 | |

Plates



Plate 2. Phase 1, piling




Plate 3. Phase 2. Ground reduction around pile caps (through made-up ground)




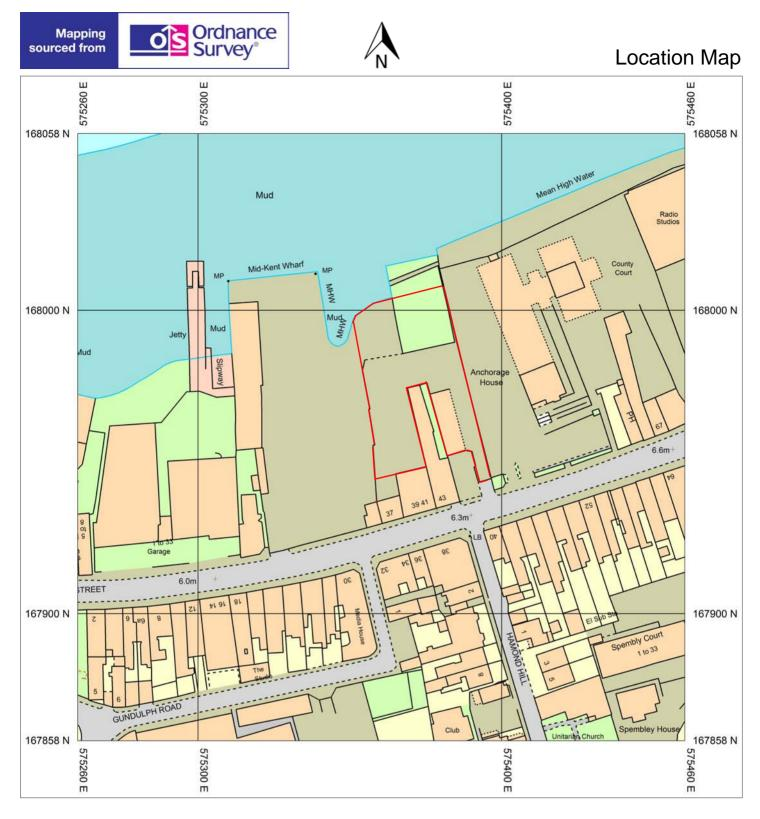
Plate 4. View of site (looking north)



Plate 5. View of river frontage (looking up river to the west)



Plate 6. View of piling along river frontage (looking down river to the east)



Produced 10/14/2014 from the Ordnance Survey National Geographic Database and incorporating surveyed revision available at this date. © Crown Copyright 2014

Reproduction in whole or in part is prohibited without the prior permission of Ordnance Survey

Ordnance Survey and the OS Symbol are registered trademarks of Ordnance Survey, the national mapping agency of Great Britain.

The representation of a road, track or path is no evidence of a right of way.

The representation of features as lines is no evidence of a property boundary.

Scale 1:1250

Supplied By: National Map Centre Kent Serial number: 001154290

Plot Centre Coordinates: 575360, 167958

37 High Street

Chatham ME4 4EN









| Legend | |
|-----------------|---|
| | Site Boundary |
| | Proposed Trees & Shrubs |
| | Surface parking spaces (2.4m x 4.8m) |
| | refuse & recycling bins |
| \triangleleft | building entrances |
| Schedule of | Accommodation |
| 18 no. 2 bec | flats © approx. 50sqm d/3 person flats © 61sqm d/4 person flats © 70sqm |
| 40no. units 1 | Total |
| 48 parking s | paces total |
| | |
| | |
| | |
| | |
| | |
| | |
| | |
| | |
| | |
| | |
| | |
| | |
| | |
| | |



Rev C Lift over run shown Rev BBins Store position amendedRev ADry means of escape omitted

© THIS DRAWING IS THE COPYRIGHT OF GO PLANNING LTD. It shall not be in any way used or reproduced without their prior written consent. All dimensions are to be checked on site or in the workshop prior to commencing any work. Work only to figured dimensions. Any discrepancies are to be reported to the Architect.

Z:\Projects\2012-249- Chatham Riverside\Planning\DWG\Unit Types\Floor Plan A1

